
COLORADO CULTURAL RESOURCE SURVEY

Architectural Inventory Form

Page 1

This survey form represents an UNOFFICIAL COPY and is provided for informational purposes only. All information, particularly determinations of eligibility for the National Register, the State Register, or as a local landmark, can and will change. Please contact the Colorado Historical Society Office of Archaeology and Historic Preservation for an official copy of this document.



I. IDENTIFICATION

1.	Resource number:	5BL.10461			Parce	l number:	158321224001
2.	Temporary resource number:						
3.	County:	Boulder					
4.	City:	Eldora					
5.	Historic building name:	Erling Hans	en Cabin				
6.	Current building name:	"Columbine	Chalet" Cabin; Harriet	t Hansen Cabir	1		
7.	Building address:	660 Bryan A	Avenue				
8.	Owner name:	Harriett Hansen					
	Owner organization:						
	Owner address:	3429 S Iris	Dr				
		Denver, CO	80227-4448				
44.	National Register eligibility field	assessment:	☐ Individually eligible	☑ Not eligible	☐ Need data	☐ Previou	ısly listed
	State Register eligibility field assessment:		☐ Individually eligible	■ Not eligible	■ Need data	☐ Previou	ısly listed
	Local landmark eligibility field a	ssessment:	☐ Individually eligible	Not eligible ■ Not eligible Not eligible Not eligible	■ Need data	☐ Previou	ısly listed

5BL.10461 UNOFFICIAL COPY

Page 2

ш	CEO	\sim D \wedge	DLIC	INIEODI	JATION
H.	CIEC	ハコベル	NPHIL	HALOKI	MALICIN

0	D.M., Ch. Township, 15 Danger, 70W
9.	P.M.: 6th Township: 1S Range: 73W NW 1/4 SW 1/4 SE 1/4 NW 1/4 of section 21 Grid aligned on northeast corner of section.
10	UTM Reference Zone: 13
10.	Easting: 451208 Northing: 4421963
11	USGS quad name: Nederland Scale: 7.5
• • • •	Year: 1972
12.	Lot(s): Lots 1 through 4 inclusive; Block 27
	Addition: Eldora Year of addition: 1898
13.	Boundary description and justification: The boundary, as described above, contains but does not exceed the land
	historically associated with this property.
	☐ Metes and bounds exist
III. ARG	CHITECTURAL DESCRIPTION
14.	Building Plan (footprint, shape): L-Shaped Plan
	Other building plan descriptions:
15.	Dimensions in feet: 609 square feet
16:	Number of stories: 1
17:	Primary external wall material(s): Wood/Vertical Siding
	Other wall materials:
18:	Roof configuration: Gabled Roof/Front Gabled Roof
	Other roof configuration:
19:	Primary external roof material: Asphalt Roof/Composition Roof
	Other roof materials:
20:	Special features: Chimney Porch
21:	General architectural description: This cabin consists of a front-gabled original core with a shed-roof addition to the south half of its east elevation.
	Oriented to the north, this cabin rests on a random-coursed granite foundation. Vertical, board-and-batten siding clads the exterior walls. Windows are generally 4-light hopper, awning, or casement, with white-painted wood frames and blue-painted wood surrounds. The west elevation hosts single-light windows. The principal doorway opens in the center of the symmetrical facade. It hosts a blue-painted, paneled wood door, opening behind a white-painted, aluminum-frame storm door. The doorway provides access to an unsheltered wood porch with decorative balustrade. Steps approach the porch from the west. Brown sheets of asphalt cover the front-gabled main and all other roof surfaces, and the rafter ends are exposed. A short, random-coursed granite chimney protrudes from the south end of the roof ridge.
22.	Architectural style: Late 19th And Early 20th Century American Movements/Rustic
	Other architectural style:
	Building type:
23.	Landscape or special setting features:
	This property is located within a canyon, at the base of the canyon's south slope. The elevation is around 8,600 feet above mean sea level. Houses are irregularly spaced along Bryan Avenue, a narrow, generally east-west road. Surrounding the cabin is a dense stand of aspens.
24.	Associated building, features or objects:

IV. ARCHITECTURAL HISTORY

There are no other buildings associated with this property.

25. Date of Construction: 1948 ☒ Actual ☐ Estimate

Source of information: Boulder County Assessor Cards. Carnegie Branch Library for Local History, Boulder Public Library System. Record dates vary from 1949 to 1975.

Hansen, Harriett. Interview with Adam Thomas, 20 March 2008.

Eldora Survey

UNOFFICIAL COPY

Page 3

26. Architect: No architect was used to design this cabin.

Source of information: Hansen, Harriett. Interview with Adam Thomas, 20 March 2008.

27. Builder: Erling C. Hansen

Source of information: Hansen, Harriett. Interview with Adam Thomas, 20 March 2008.

28. Original Owner: Erling C. Hansen

Source of information: Quit Claim Deed 90465792. From Leonard R. and Grace H. Eaton to Erling C. Hansen, 12 July

1948. Boulder County Clerk and Recorder, book 830, p. 172.

29. Construction history:

According to Boulder County tax assessor records, this cabin was constructed in 1948. An analysis of the style, materials, and historical records corroborates this date. It was constructed by its original owner, Erling Hansen. This cabin originally consisted of just the front-gabled box, with the chimney engaged to what was then the rear (south) elevation. It lacked any kind of porch. According to Harriett Hansen, her brother, Erling Hansen, was always improving the building. Those improvements include additions to the rear and east elevation, and the construction of the front deck.

30. Location: Original Location Date of move(s):

V. HISTORICAL ASSOCIATIONS

31. Original use(s): Domestic/Cabin
32. Intermediate use(s): Domestic/Cabin
33. Current use(s): Domestic/Cabin
34. Site type(s): Vacation Residence

35. Historical background:

The builder and original owner of this cabin, constructed in 1948, was Erling C. Hansen. He was born on February 10, 1922, in Kimballton, Iowa, the only boy in a family of six children. His father, Christian Hansen, had immigrated from Denmark and was a painter and decorator, as well as a musician. His mother, Emma Hansen, was born in Nebraska to Danish parents.

In 1923, Christian Hansen's brother, Carl Hansen, invited his sibling and his sibling's family to visit Carl's summer retreat in Eldora. The place made such an impression that the Christian Hansen family left their brand new home in Kimballton, Iowa, and resettled in Denver, with plans to spend every summer in Eldora. In 1925, they spent their first summer in Happy Valley, renting the "Glen Eden" cabin immediately east of this property, at 640 Bryan Avenue (5BL.10454). Members of the family continued to return to Eldora each summer for the rest of their lives.

Erling Hansen remained the owner of this property until his death on September 15, 1991. The following April, his estate transferred the property to his sisters. By 1992, the owners were Harriett Hansen and her husband, Lorang Hansen. (Despite having the same surname, Lorang Hansen was not related to Harriett and was Norwegian rather than of Danish descent.)

Lorang Bertil Hansen was born on November 11, 1920, in Tonsberg, Norway. He arrived in Denver for special training while serving in the Norwegian Air Force. Harriet's family often hosted foreign youth for dinner and invited Lorang and another young Norwegian to their home for Thanksgiving. Lorang and Harriet eventually married and had three children: Christian, Thor, and Nils. Lorang Hansen died on December 19, 1997. Harriett remains the sole owner and returns to Eldora each summer.

36. Sources of information:

Boulder County Assessor Records.

Boulder County Assessor Cards. Carnegie Branch Library for Local History, Boulder Public Library System. Record dates vary from 1949 to 1975.

Deeds 90465792, 1177288, 1210281, and 1249854. Weld County Clerk and Recorder.

Hansen, Harriett. Interview with Adam Thomas, 20 March 2008.

Hansen, Harriett. "An Eldora Memory." In the Eldora Civic Association Newsletter, 1995-1999.

"A Tribute to Our Friends: Loran Hansen." In the Eldora Civic Association Newsletter, 1995-1999.

Eldora Survey

5BL.10461 UNOFFICIAL COPY

Page 4


U.S. Census of 1930. Denver, Denver County, Colorado. Roll: 232; Page: 7A; Enumeration District: 8; Image: 887.0.

VI.	SIG	NIFICANCE
	37.	Local landmark designation:
	38.	Applicable National Register criteria:
		 A. Associated with events that have made a significant contribution to the broad patterns of our history.
		☐ B. Associated with the lives of persons significant in our past.
		C. Embodies the distinctive characteristics of a type, period, or method of construction, or that represent the work of a master, or that possess high artistic values, or that represent a significant and distinguishable entity whose components may lack individual distinction.
		☐ D. Has yielded, or may be likely to yield, information important in prehistory or history.
		☐ Qualifies under Criteria Considerations A through G (see manual).
		☐ Does not meet any of the above National Register criteria.
		Applicable Colorado State Register criteria:
		A. Associated with events that have made a significant contribution to history.
		☐ B. Connected with persons significant in history.
		☐ C. Has distinctive characteristics of a type, period, method of construction or artisan.
		☐ D. Is of geographic importance.
		☐ E. Contains the possibility of important discoveries related to prehistory or history.
		☐ Does not meet any of the above Colorado State Register criteria.
		Applicable Boulder County landmark criteria:
		1. the character, interest, or value of the proposed landmark as part of the development, heritage, or cultural characteristics of the county;
		2. the proposed landmark as a location of a significant local, county, state, or national event;
		□ 3. the identification of the proposed landmark with a person or persons significantly contributing to the local, county, state, or national history;
		4. the proposed landmark as an embodiment of the distinguishing characteristics of an architectural style valuable for the study of a period, type, method of construction, or the use of indigenous materials;
		5. the proposed landmark as identification of the work of an architect, landscape architect, or master builder whose work has influenced development in the county, state, or nation;
		☐ 6. the proposed landmark's archaeological significance;
		☐ 7. the proposed landmark as an example of either architectural or structural innovation; and
		8. the relationship of the proposed landmark to other distinctive structures, districts, or sites which would also be determined to be of historic significance.
		Does not meet any of the above Boulder County landmark criteria.

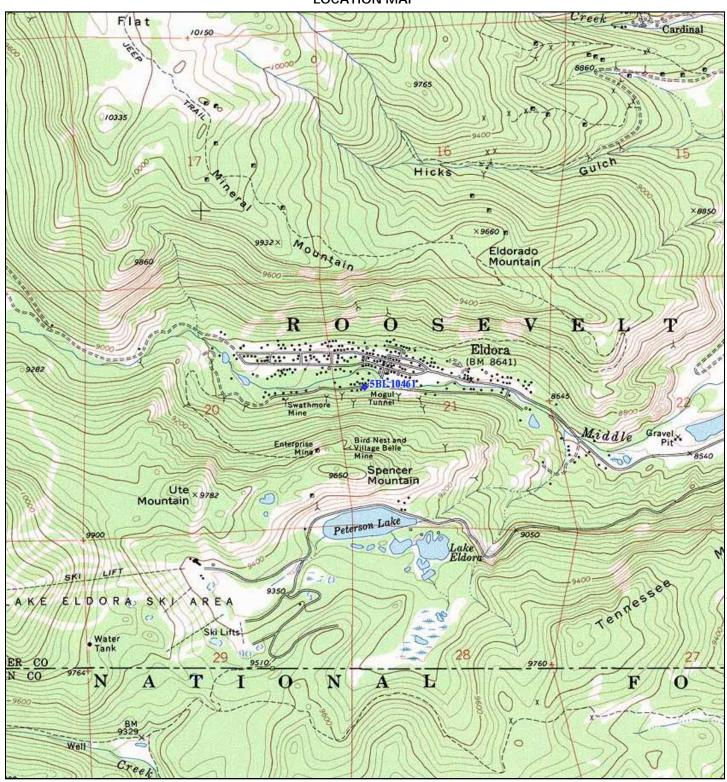
5BL.10461 **UNOFFICIAL COPY**

	39.	Areas of significance: Social H	listory			
	40.	Period(s) of Significance: 194	8-1958			
	41.	Level of Significance:	lational State Local			
		Statement of Significance:				
		This property is significant for its association with the mid twentieth-century development of Eldora as a summer vacation destination. As well, it is significant for its association with Eldora as a family tradition. The builder had been coming to Eldora since 1925 and the building remains in the same family. However, the levels of architectural and historical significance are not to the extent that this property would qualify for individual listing in the National				
			ne Colorado State Register of Historic Prope	erties, or as a Boulder County Landmark.		
	43.	Assessment of historic physical i	0 3			
		Constructed in 1948, this cabin exhibits a moderate level of physical integrity relative to the seven aspects of integrity as defined by the National Park Service and the Colorado Historical Society: location, setting, design, materials, workmanship, feeling, and association. While additions have altered the original form, they were constructed by the original builder and are generally compatible in design yet subordinate to the original building. The cabin retains sufficient physical integrity to convey its historical and architectural significance.				
∕II.	NA	TIONAL REGISTER ELIGIBI	LITY ASSESSMENT			
	44.	National Register eligibility field		eligible Need data Previously listed		
		State Register eligibility field ass	_ , , _	eligible Need data Previously listed		
		Local landmark eligibility field as		eligible		
	45.	Is there National Register district				
	Discuss: This survey inventoried properties surrounding but not included within the Eldora National Register District (5BL.758). Moreover, this inventory was conducted as an intensive-level selective survey and therefore lacks the continuity of resource data necessary to determine any expansion of the existing district boundaries or to recommend the creation of a new district.					
		If there is National Register distri	ict potential, is this building contributing:	☐ Yes ☐ No ☒ N/A		
	46.	If the building is in existing Natio	onal Register district, is it contributing:	☐ Yes ☐ No ☑ N/A		
/III	RE	CORDING INFORMATION				
	47.	Digital photograph file name(s):	bryanave0660 - 1 to - 4			
		Digital photographs filed at:	Boulder County Parks and Open Space 5201 St. Vrain Rd Longmont, CO 80503			
	48.	Report title:	Eldora Historical and Architectural Survey, 2007-08			
	49.	Date(s):	12/18/2007			
	50:	Recorder(s):	Adam Thomas, Jeffrey DeHerrera, and Sierra Standish			
	51:	Organization:	Historitecture, LLC			
	52:	Address:	PO Box 419			
	53:	Phone number(s):	Estes Park, CO 80517-0419 (970) 586-1165			

SKETCH MAP



LOCATION MAP



Source: U.S. Geological Survey 7.5' Nederland - 1972